

Based on survey by others. Drawing for planning purposes only. Drawings Copyright or Michael Ramus Architects and not to be passed to any other party without written consent.

Area 1&9&12&18&19

Pyracantha orange glow 2L pot 40/60 height, 3 per metre Prunus Otto Luyken 2L pot 3-5 per metre 20-40cm height Pyracantha Rogersiana 2L pot 40/60 height, 3 per metre

Photinia Red Robin 3L pot 40/60 height 3 per metre single stagger 300mm Pyracantha Rogersiana 2L pot 40/60 height, 3 per metre

Area 4&5

30No Cotoneaster x Skogholm

30-40No Diactor, 2L pot 35No Viburnum x Juddii

30-40, 3L pot

35 Hedera Helix Glacier

40-60, 2L pot Area 10

Herace fencing for

construction. All works

within the RPA's to be

\ \ New landscaped areas

RPA's during

work by hand.

Native mix of Quickthorn 45-60cm, 300mm apart staggered, Hornbeam 45-60cm, 450mm apart staggered, Privet 45-60cm, 300mm apart

staggered. Area 13&14

Cotoneaster Coral Beauty to frontline, 3per metre sq. To rear Contoneaster Lacteus, 3per meter sq.

Area 15 Euonymus Japonicus Mont, 450mm centres.

Pyracantha Rogersiana, 500mm centres.

Area 17

Cotoneaster Lacteus. 3 per metre sq.

Note - No area 11 (omitted)

Pre-seed fertiliser to be applied in accordance with manufacturers instructions. Lightly rake areas after sowing. Seed to be Germinal Seeds mix A19 'All Purpose Landscaping' (or similar) MAINTENANCE: To be carried out at approximately monthly intervals to

include the following by contactor until transferred to management Eradicate weeds by hand or appropriate chemical means.

b. Cut out dead or / and damaged stock or branches, prune as

c. Ensure all shrubs and trees are firmed in, securely staked and tied.

Collect litter, sweep and tidy site.

e. Apply suitable non-residual pesticides, fungicides, fertilisers and water as required. f. Carry out grass mowing to turf when attained 100mm, cut to 35mm

(50mm for g. All hedges to plot frontages be maintained at a max height of 1.0 to

1.5 m. Hedges and shrub planting if within within visibility splays to be maintained in accordance with current highways design guidelines at

WATERING: all plant material to be watered by contactor until transferred to management company in dry periods until established during April through to September. Frequency of watering regime to de determined by weather conditions, soil conditions and underlying geology, all plant beds to be watered to ensure soil is consistently moist to promote successful establishment. As a guide only it is suggested that during hot, dry periods, plants are to be watered every six to ten days

<u>Tree</u> Number	Species	Category	RPA	
			<u>radius</u>	
T1	Lime	В	5.4	
T2	Lime	В	3.6	
T3	Lime	В	3.9	
T4	Lime	В	3.9	
T5	Lime	В	4.5	
T6	Lime	В	4.8	
T7	Lime	В	6.0	
T8	Lime	В	4.8	
T9	Lime	В	6.3	
T10	Lime	В	4.8	
T11	Lawson Cypress	U	n/a	Fell
T12	Lime	В	4.5	
T13	Lime	В	5.4	Felled due to excessive
				leaning
T14	Mountain Ash	U	2.4	Fell
T15	Flowering Cherry	С	2.4	Fell
T16	Hornbeam	В	4.5	
T17	Hornbeam	В	6.3	
T18	Common Hazel	С	4.8	Felled
T19	Hornbeam	В	3.0	
T20	Swedish Whitebeam	В	3.9	
T21	Ash	В	4.2	
T22	Hornbeam	В	5.4	
T23	Hornbeam	С	8.7	Felled due to fungus
T24	Hornbeam	С	8.7	Felled due to fungus

Drawing to be read in conjunction with Clay Civil Consultants drawing C-1002-101.



76 Priory Road, Kenilworth, Warwickshire, CV8 1LQ 0 1 9 2 6 5 1 2 4 0 0 info@ramus-architects.co.uk

Feasibility layout for 401 London Road, Coventry

Mr P Wroe

Drawing title: Proposed tree protection, landscape & external works Plan

1:200 @ A1

Sept 2023

1680-LP-01\_P



Based on survey by others.
Drawing for planning purposes only.
Drawings Copyright or Michael Ramus Architects and not to be passed to any other party without written consent.



76 Priory Road, Kenilworth, Warwickshire, CV8 1LQ 0 1 9 2 6 5 1 2 4 0 0 info@ramus-architects.co.uk

lot

Feasibility layout for 401 London Road, Coventry

Client :

Mr P Wroe

Drawing title:

Block One Plans & Elevations

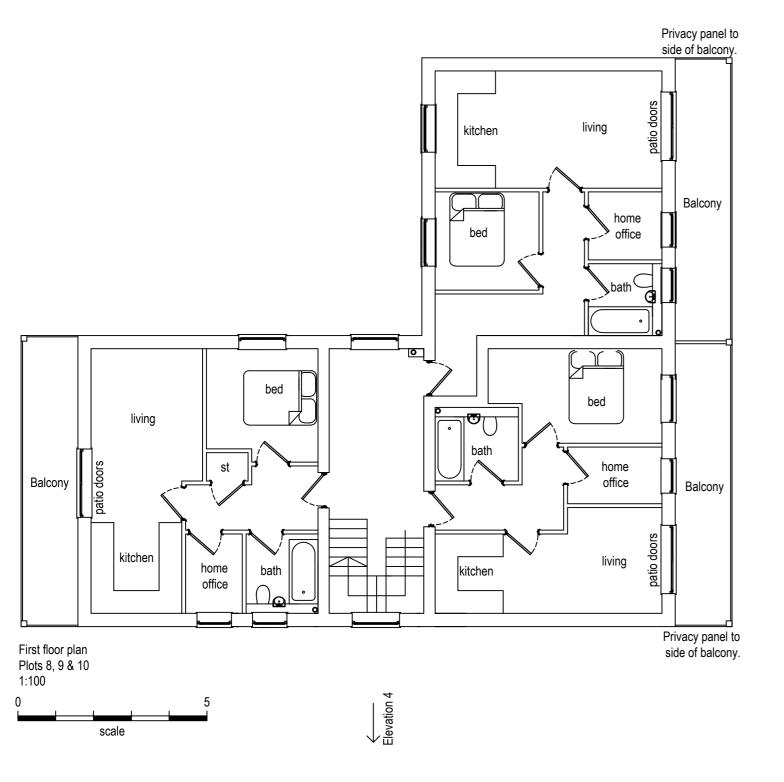
Scale:

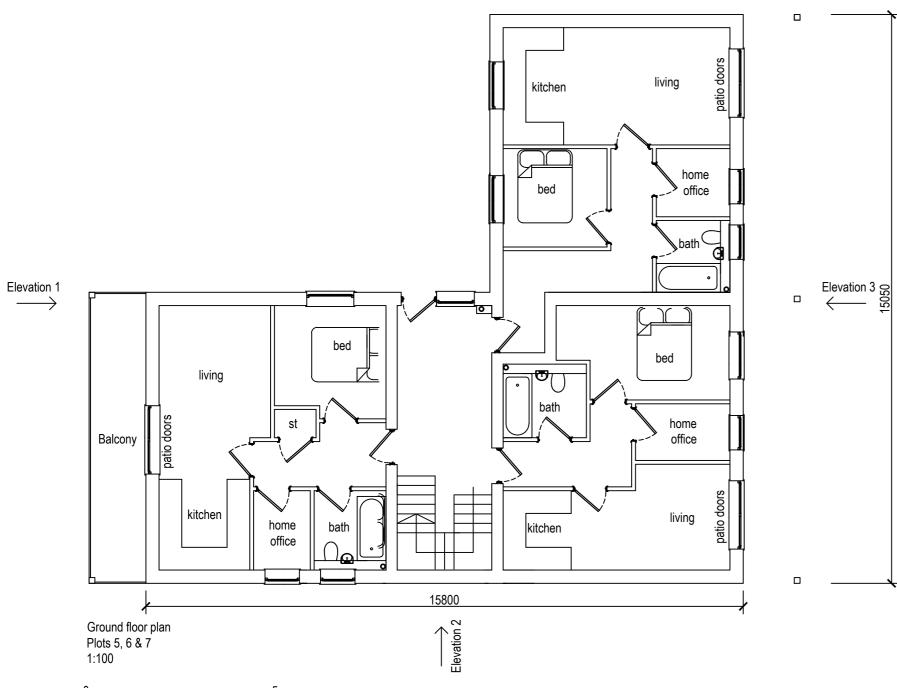
1:100 @ A2

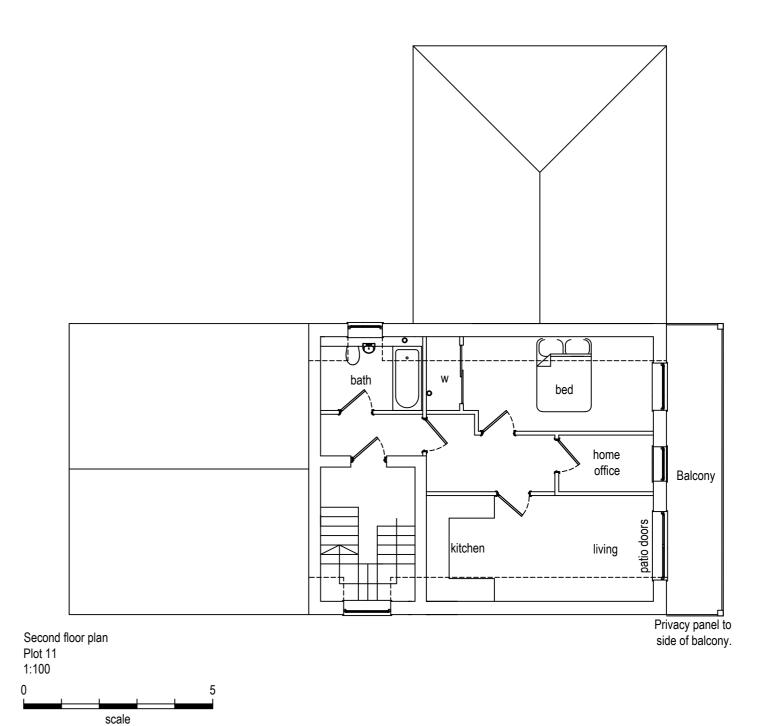
Date: Dec 2023

Dwg No :

1680-P-02\_P







Based on survey by others.
Drawing for planning purposes only.
Drawings Copyright or Michael Ramus Architects and not to be passed to any other party without written consent.



76 Priory Road, Kenilworth, Warwickshire, CV8 1LQ 0 1 9 2 6 5 1 2 4 0 0 info@ramus-architects.co.uk

Job:

Feasibility layout for 401 London Road, Coventry

Client :

Mr P Wroe

Drawing title :

Block Two Plans

Scale: 1:100 @ A2

Date :

Sept 2023

1680-P-03\_H

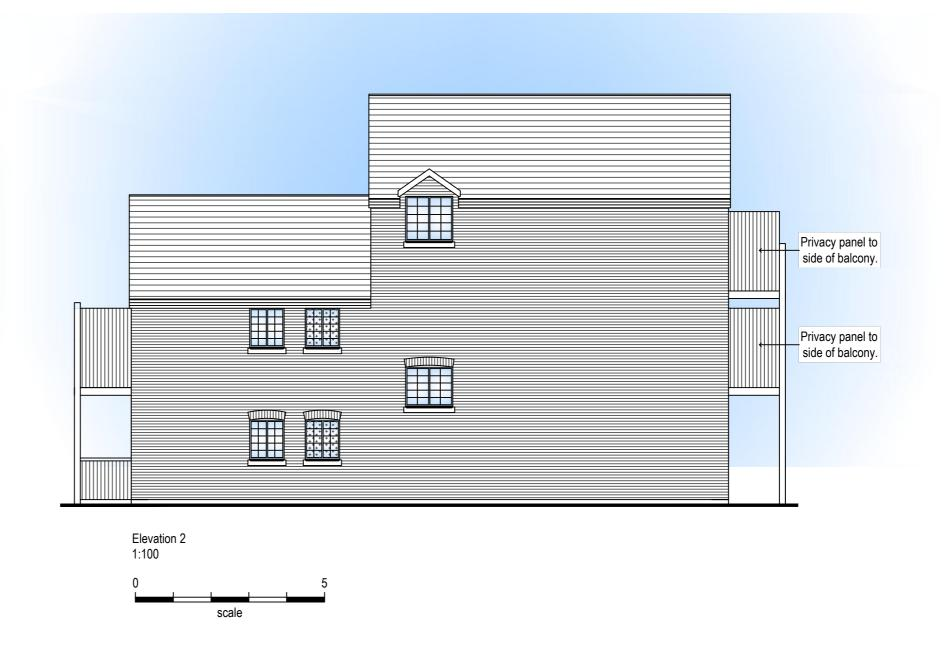
Based on survey by others. Drawing for planning purposes only.

Drawings Copyright or Michael Ramus Architects and not to be passed to any other party without written consent.











76 Priory Road, Kenilworth, Warwickshire, CV8 1LQ 0 1 9 2 6 5 1 2 4 0 0 info@ramus-architects.co.uk

Feasibility layout for 401 London Road, Coventry

Client:

Mr P Wroe

Drawing title :

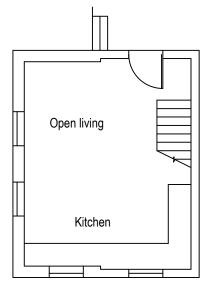
Block Two Elevations

Scale: 1:100 @ A2

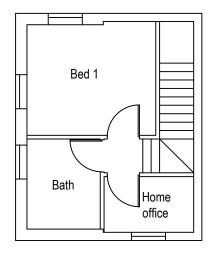
Date: Sept 2023

Dwg No :

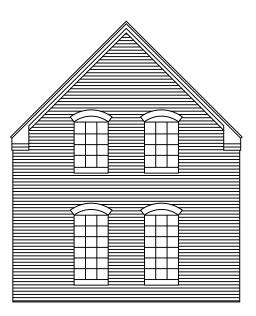
1680-P-04\_J



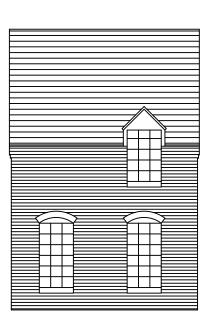
Proposed granary Ground floor plan 1:100



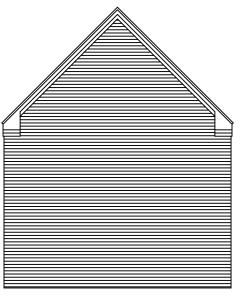
Proposed granary First floor plan 1:100




Proposed granary Side elevation 1:100



Proposed granary Front elevation 1:100



Proposed granary Side elevation 1:100



Proposed granary Rear elevation 1:100

Based on survey by others.
Drawing for planning purposes only.
Drawings Copyright or Michael Ramus Architects and not to
be passed to any other party without written consent.



76 Priory Road, Kenilworth, Warwickshire, CV8 1LQ 0 1 9 2 6 5 1 2 4 0 0 info@ramus-architects.co.uk

Job:

Feasibility layout for 401 London Road, Coventry

Client:

Mr P Wroe

Drawing title:

Proposed granary plans and elevations

Scale: 1:100 @ A3

Date:

Jan 2024

Dwg No:

1680-P-07\_A